
# Kansas Geological Survey Water Programs

Information for Consideration of HB2279

February 8, 2023







## 6 Major Programs



- Home to some of the World's Top Scientists in their fields
- Recognized as one of the Nation's top research institutions

### Energy



- Hydrocarbon Resources characterization & geologic assessment
- Carbon Capture, Utilization, and Storage
- Hydrogen Economy Development
- Oil & Gas Mapper

# Archive, Data & Education



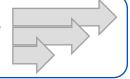
- Wichita Sample Library
- Core Library & Watney Laboratory
- Data Resources
- Publications, outreach, & Education

### Water Resources



- Groundwater level monitoring
- Water quality research
- Aquifer modeling
- Streambank stability & reservoir management

# Geophysics & Hazards



- Seismic hazard monitoring
- Arbuckle water level monitoring
- Geophysical void detection & subsidence risk assessments

# Digital Tech & GIS



- State Geographic Info. Systems Hub
- Next-Generation 911
- KOLAR State-wide Well Reporting
  & Abandoned wells
- Geomorphology

### Geological Resources

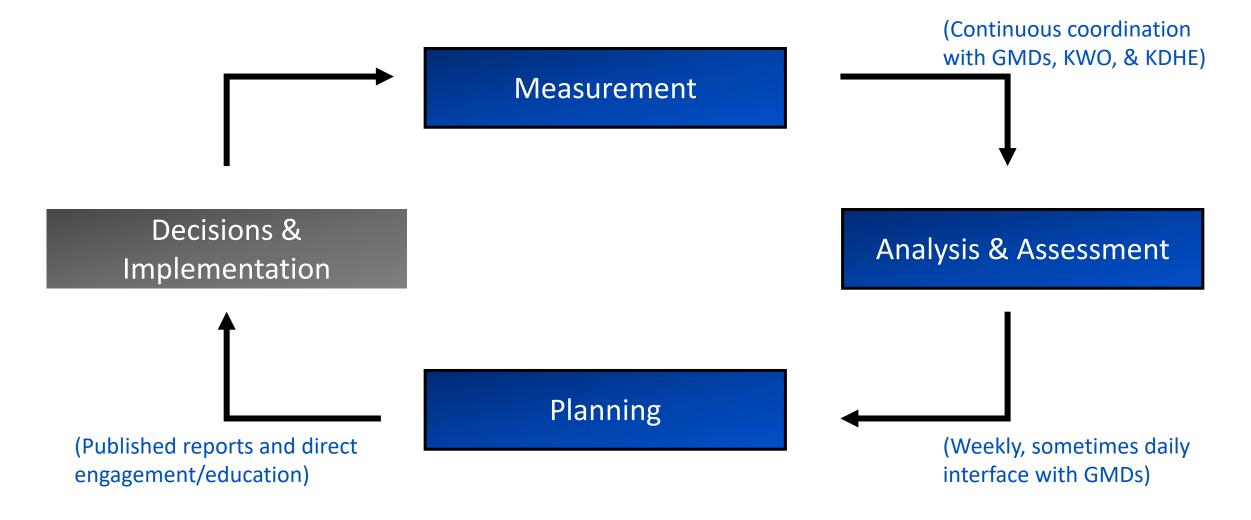


- Critical Minerals
- Road Aggregates (KDOT)
- ODYSSEY Program, Geoarcheology
- STATE Map

## KGS is Essential for Kansas' Future



Kansas Geological Survey work is integral in 3 out of 4 resource management steps



## 3 Water Program Elements are Indispensable



### KGS Water Resources



#### 1. Water Level Monitoring Program:

- The KGS is the principal organization responsible for collecting, analyzing, and reporting on the status of water levels throughout the High Plains aquifer (including the Ogallala aquifer)
- This program requires hand measurement of ~1500 industrial/agricultural well sights annually
- And measurement and maintenance of a series of continuously monitored index wells

#### 2. Groundwater Modeling Program:

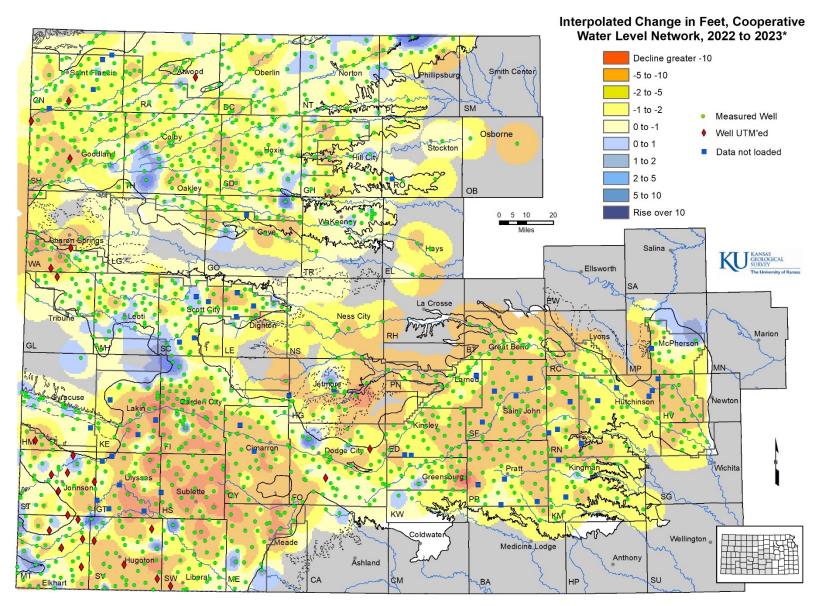
- Computer (numerical) models are essential for delineating, understanding, and forecasting the complex interactions of water input and offtake, as well as contaminant migration at the regional and local scales.
- Modeling work is underway for each of the Kansas GMDs
- Models must be maintained and upgraded both at annual and multi-year timeframes to ensure accuracy

#### 3. Water Quality Monitoring Program:

- Ambient water quality must be measured and analyzed
- The State's program was halted in 2000 due to budget cuts
- The KGS and KDHE are partnered with the KWO to re-initiate monitoring
- Phase-1 integrates four monitoring regions of specific concern

## **Groundwater Level Modeling Program**





<sup>\*</sup>Results are based only on the cooperative network (KGS and KDA-DWR) and do not include sub-regional networks from the KGS, KDA-DWR or local GMDs.

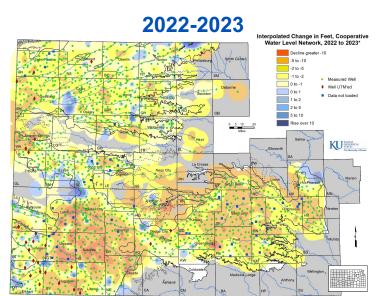
#### **Water Level Monitoring Program:**

- The KGS is the principal organization responsible for collecting, analyzing, and reporting on the status of water levels throughout the High Plains aquifer (including the Ogallala aquifer)
- This program requires hand measurement of ~1500 industrial/agricultural well sights annually
- And measurement and maintenance of a series of continuously monitored index wells

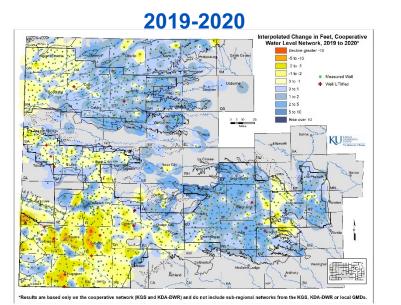
# 2022 – 2023 Program

## Water Resources

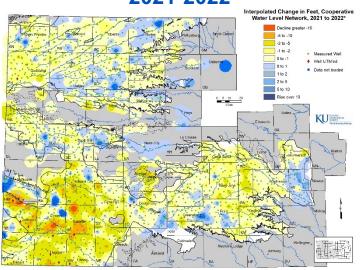




\*Results are based only on the cooperative network (KGS and KDA-DWR) and do not include sub-regional networks from the KGS, KDA-DWR or local GMDs.

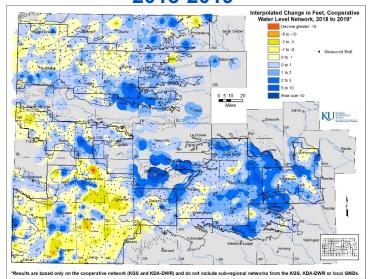


2021-2022

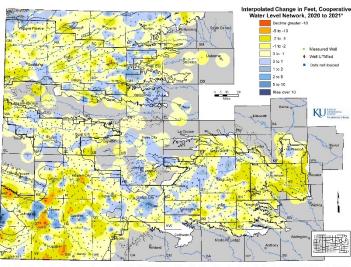


Results are based only on the cooperative network (KGS and KDA-DWR) and do not include sub-regional networks from the KGS. KDA-DWR or local GMDs.

#### 2018-2019

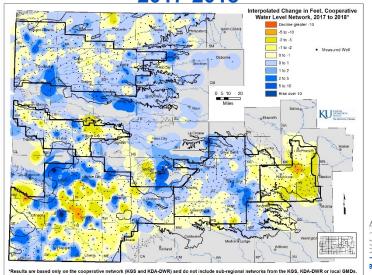


#### 2020-2021



\*Results are based only on the cooperative network (KGS and KDA-DWR) and do not include sub-regional networks from the KGS, KDA-DWR or local GMDs

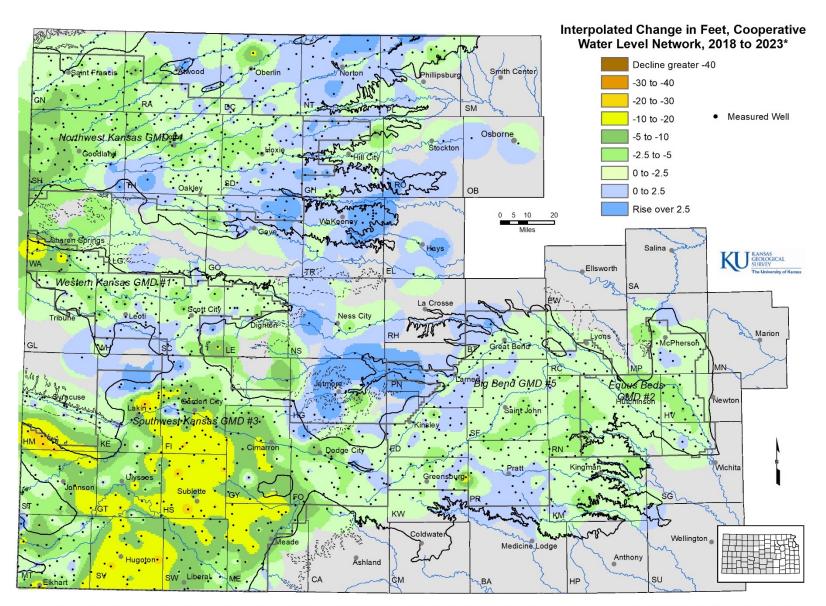
#### 2017-2018





## **Groundwater Level Modeling Program**



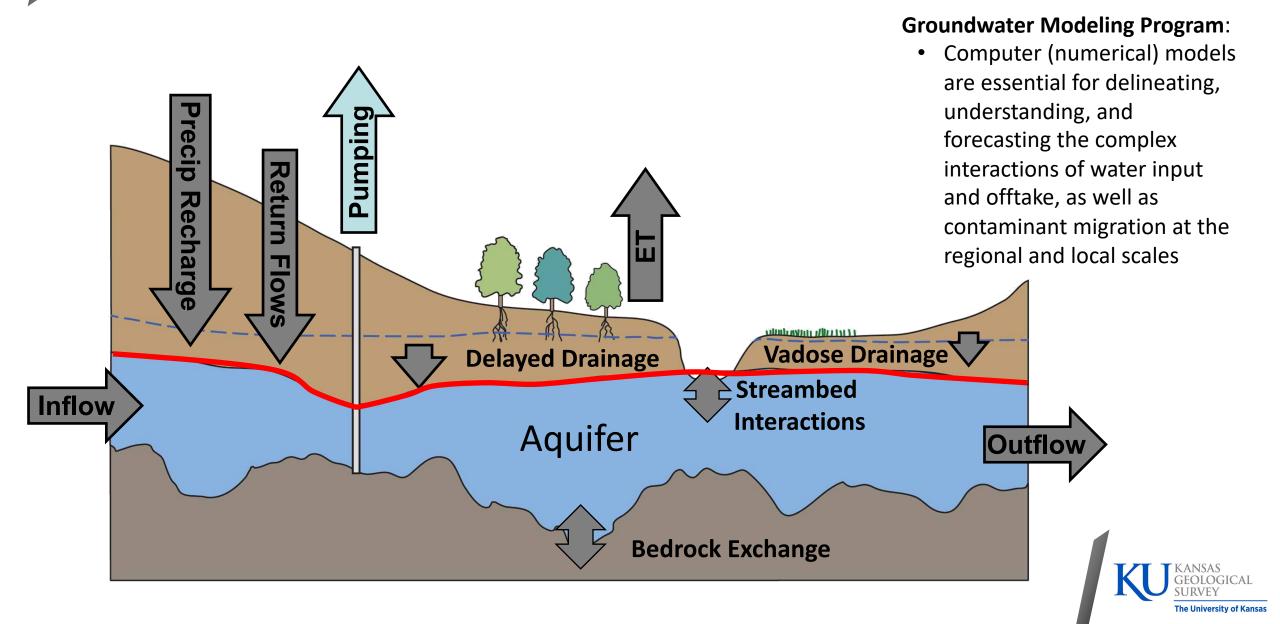


#### \*Results are based only on the cooperative network (KGS and KDA-DWR) and do not include sub-regional networks from the KGS, KDA-DWR or local GMDs.

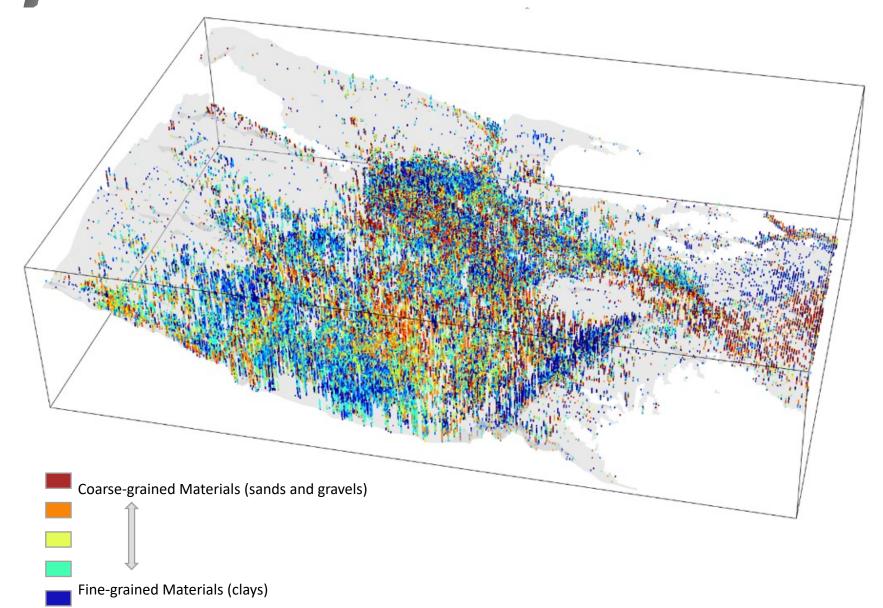
#### **Water Level Monitoring Program:**

- The KGS is the principal organization responsible for collecting, analyzing, and reporting on the status of water levels throughout the High Plains aquifer (including the Ogallala aquifer)
- This program requires hand measurement of ~1500 industrial/agricultural well sights annually
- And measurement and maintenance of a series of continuously monitored index wells

## Groundwater Aquifer Modeling Program



## Groundwater Aquifer Modeling Program



#### **Groundwater Modeling Program:**

- Computer (numerical) models are essential for delineating, understanding, and forecasting the complex interactions of water input and offtake, as well as contaminant migration at the regional and local scales
- Modeling work is underway for each of the Kansas GMDs
- Models must be maintained and upgraded both at annual and multi-year timeframes to ensure accuracy

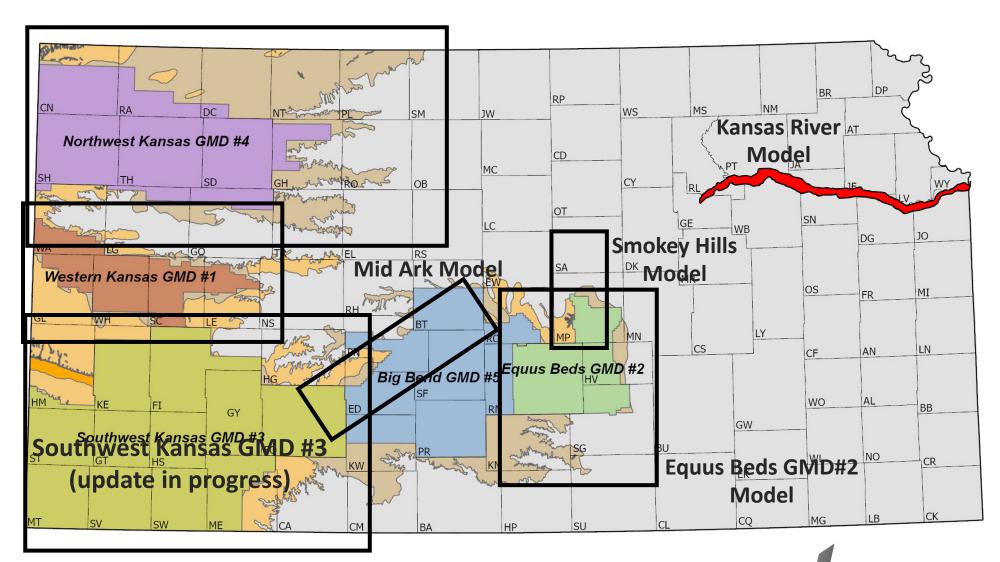


## KGS aquifer modeling activities

**GMD #4 Model** 

**GMD #1 Model** 

**GMD #3 Model** 



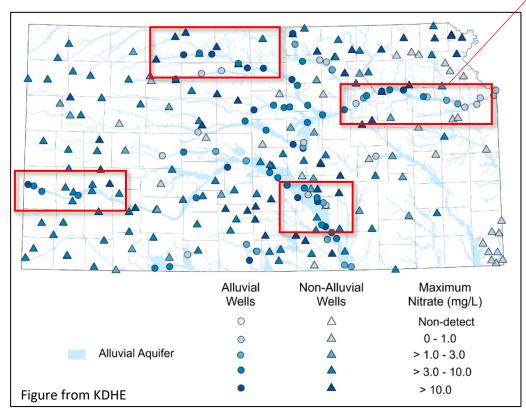


## Water Quality Monitoring Program:

# Water Quality Monitoring Program:

- Ambient water quality must be measured and analyzed
- The State's program was halted in 2000 due to budget cuts
- The KGS and KDHE are partnered with the KWO to re-initiate monitoring
- Phase-1 integrates four monitoring regions of specific concern

### **Groundwater Quality**



Historical KDHE groundwater monitoring network (200 sites; 1985-2000)

#### Phase-1 (FY24)

#### **Phased Approach**

P-1 (FY24): re-establish monitoring at 4 regional hot spots

P-2 (FY25): scale up monitoring to state-wide coverage with (sister institutions)



# Questions?

